



Managing Stormwater Runoff in Anne Arundel County

Resources for Residents & Community Champions

Sally Albright, Education & Outreach Coordinator pwalbroo@aacounty.org | 410-222-0136



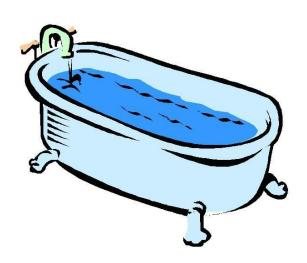
Outline

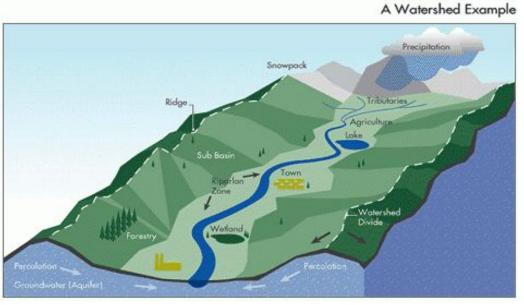
- 1. What is a watershed and how can you find out which watershed you're in?
- 2. Why is stormwater runoff a concern, especially for our County?
- **3.** Where do the regulations come from, and where does the County come in?
- 4. For PROPERTY OWNERS Watershed Protection Fee (WPRF) + tax credits
- 5. For COMMUNITIES and NGOs local resources to empower action
- **6.** For EVERYONE SeeClickFix / 311



What is a watershed?

A watershed is the **land area** where, due to slope and topography, all water will drain toward a common downstream waterway, otherwise known as a "drainage area/basin".







What are the major watersheds overlapping with

Anne Arundel County?

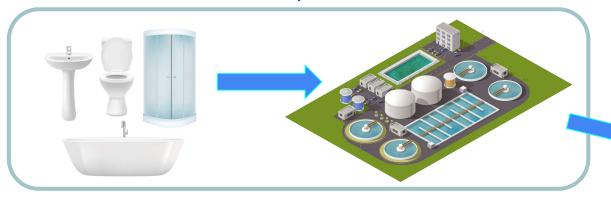
- ★ Tidal & Non-Tidal Patapsco River
- ★ Bodkin Creek
- ★ Magothy River
- ★ Severn River
- ★ South River
- **★** West River
- ★ Rhode River
- ★ Herring Bay
- ★ Upper, Middle, & Little Patuxent River





Why is stormwater runoff such a big concern in AACo?

All of Anne Arundel County's waterways are considered **impaired** because of excess levels of contaminants, mostly a result of **untreated stormwater runoff**.











What are the major pollutants of concern?











Clean water is more than a goal - it's a responsibility.

Mandated by the **1972 EPA Clean Water Act**, the Chesapeake Bay watershed was issued a Total Maximum Daily Load (aka "pollution diet"), requiring jurisdictions to mitigate harmful pollution in our waterways.

Regulated by the **Maryland Department of the Environment**, Anne Arundel County works and annually reports progress toward local clean water goals as outlined in the Chesapeake Bay TMDL and pollution discharge (NPDES MS4) Permit.

Visit AARivers.org > Chesapeake Bay TMDL Visit AARivers.org > NPDES MS4 Permit







DPW Bureau of Watershed Protection & Restoration (BWPR)

Anne Arundel County's BWPR is responsible for implementing and supporting cost-effective projects that **offset pollution from stormwater runoff**, resulting in improved water quality our **12 major watersheds**, and ultimately the Chesapeake Bay watershed overall.







How does BWPR work toward clean water goals?

- ★ Environmental Assessment & Evaluation
- ★ Modeling & Analysis
- ★ Assessment & Planning
- ★ Capital Improvement Projects
- ★ Watershed Restoration Grants for 501c Nonprofits
- ★ Watershed Restoration Contracts for Private Firms
- ★ Community Outreach & Engagement
- ★ Stormwater Infrastructure Management

Keep up with our work on Facebook and Instagram @AAWatershedBureau!



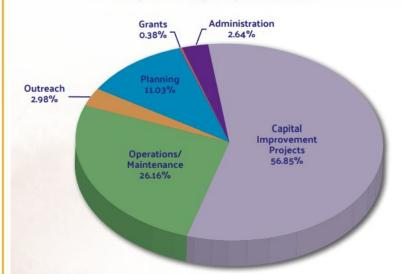


Let's talk about the Watershed Protection & Restoration Fee (WPRF)



How does the County pay for this work?





First implemented in 2015, all property owners in Anne Arundel County pay an annual Watershed Protection & Restoration Fee (WPRF) via property taxes.

In Fiscal Year 2023 (July 1, 2022-June 30, 2023)...

Over 50% of our funding was directly reinvested into Watershed Restoration Capital Improvement Projects.

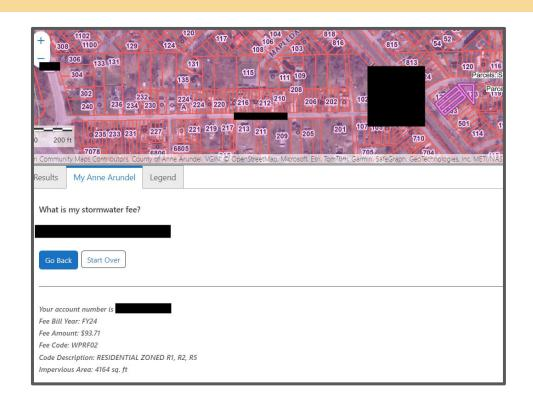
Visit AARivers.org > Watershed Protection & Restoration Fee (WPRF)



How to look up the WPRF charged to your property

Watershed Protection & Restoration Fee Viewer

Visit AARivers.org > Watershed Assessment & Planning





Get (tax) credit for your work.



Step 1. Know what you're being charged.

County residents can use our ArcGIS mapping application to look up the annual Watershed Protection & Restoration Fee (WPRF) charged to their property taxes.





Step 2. Find a BMP that works for you!

Learn about how to install and maintain a qualifying stormwater Best Management Practice (BMP) on your property in AACo.





Step 3. Apply for the Stormwater Management Property Tax Credit.

Qualifying improvements installed within 45 days of submitting an application can earn a credit of 10% of installation costs (up to \$10,000).





Step 4. Apply for the WPRF Credit.

Maintaining a qualifying stormwater BMP on your property can reduce your annual property's WPRF by up to 50%.



For questions about these tax credit programs, please contact us at 410-222-7536 or wprf@aacounty.org.

Visit AARivers.org > Watershed Protection & Restoration Fee (WPRF)



Local Resources to Take Action on COMMUNITY-SCALE Stormwater Issues

- 1. Publicly Accessible Data and Web Tools
- 2. Storm Drain Markers
- 3. Pet Waste Outreach Support
- 4. Community Cleanup Support
- 5. AACo Watershed Restoration Grant Program



1) Publicly Accessible Data and Web Tools

The second of th

Datasets:

- septic, sewer, water, and stormwater infrastructure
- stream problem and priority area inventories
- land use and forest cover data

Web-Based Tools:

- Watershed Features/Assets Mapping Application
- Capital Improvement Projects Viewer
- Stormwater BMP Credit Calculator
- Restoration Estimator Tool
- SPSC Sizing Tool
- DPW Rainfall Monitoring Gauge Data Viewer

Visit AARivers.org > Watershed Assessment & Planning



2) Storm Drain Markers



AACo BWPR can provide you with all necessary training and materials - at no cost to you!

Visit AARivers.org > Education & Outreach > Take Action



3) Pet Waste Outreach Support











- Anne Arundel County waterways are closed to human contact for 48 hours after EVERY storm exceeding 1" rainfall due to bacteria pollution.
- A single gram of dog waste can contain 23 million bacteria.
- 2-3 days of waste from 100 dogs can contribute enough bacteria to close 20 miles of the Bay to swimming and fishing.
- **48%** of County residents own pets (10% more than US average).
- 70% of County pet owners report letting their dog(s) swim in the Bay.







Visit AARivers.org > Education & Outreach > Take Action



4) Community Cleanup Support

- DPW Bureau of Highways and DPW Waste
 Management Services can provide dumpsters
 and trash pickup
- DPW Bureau of Watershed Protection & Restoration can provide contractor bags, as well as lend out trash grabbers and high-visibility vests
- DPW Bureau of Watershed Protection & Restoration and Department of Recreation & Parks can assist with obtaining permission to work on County property



Visit AARivers.org > Education & Outreach > Take Action




5) AACo Watershed Restoration Grant Program

ELIGIBLE APPLICANTS: 501c nonprofit organizations

FUNDING RANGE: up to \$300,000

PROGRAM FOCUS: implementation of nature-based stormwater Best Management Practices (BMPs), such as...

- Rain Gardens & Bioretentions
- Step-Pool & Regenerative Stormwater Conveyances
- Floodplain Valley Restorations
- Living Shorelines
- and others!



Visit AARivers.org > Watershed Restoration Grant Program



This last bit is for EVERYONE!



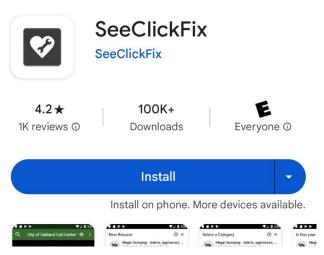
Submit a concern or issue to the County for assistance by dialing 311 or using SeeClickFix

Categories for stormwater concerns:

"Drainage Maintenance"

"Drainage Complaint" (non-roadway)





Google "AACo SeeClickFix" or visit this link: https://seeclickfix.com/md_anne-arundel



Get to know your local watershed-focused NGOs!

- **★** All watersheds:
 - Anne Arundel Watershed Stewards Academy
 - Alliance for the Chesapeake Bay
 - Chesapeake Bay Trust
 - Scenic Rivers Land Trust
- ★ Patapsco: Anne Arundel Patapsco River Alliance
- ★ Magothy: Magothy River Association
- ★ Severn: Severn River Association & Severn Riverkeeper
- ★ South/West/Rhode: Arundel Rivers Federation
- ★ Patuxent: Patuxent Riverkeeper
- ★ and many more!

Visit AARivers.org > Education & Outreach





Don't be a stranger!

Sally Albright, Education & Outreach Coordinator

Anne Arundel County DPW Bureau of Watershed Protection & Restoration

pwalbroo@aacounty.org | 410-222-0136

Visit our website at www.AARivers.org

Follow us on Facebook & Instagram @AAWatershedBureau

